

Alachua County
Department of Growth Management
10 SW 2nd Avenue, Gainesville, FL 32601
Telephone (352) 374-5249
Alachua County Growth Management Website

DOCK APPLICATION REQUIREMENTS

Yes Pre-application screening (apply at Citizenserve.com/alachuacounty)

Yes Floodplain Dev. Permit Application and Public Works Admin. Review Form

Yes All Development Plan Sheets

N/A Yes Existing Plan on a Survey or Aerial Map

Location on Lake, Setbacks from side property lines extended into the water, Dock Dimensions (include any overhangs, floating and temporary structures, personal water craft lifts and racks, boat mooring poles and areas, etc.), Square Footages (see diagram below), and North Arrow.

Yes New/Rebuild Development Plan

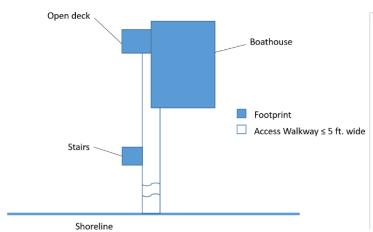
New/Rebuild Location on Lake, All Additions, Setbacks from side property lines extended into the water, Dock Dimensions (include any overhangs, floating and temporary structures, personal water craft lifts and racks, boat mooring poles and areas, etc.), Square Footages (see diagram below), and North Arrow.

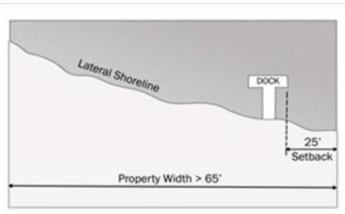
Yes Elevation Views

 Lake View and Side View showing total height above decking with all other dimensions.

Yes Navigational Plan on an Aerial Map

Displaying the proposed access path of watercraft from the dock into the water, the
position of the proposed dock relative to adjacent docks, and the navigational path of
other watercraft in the water.





Include Total Footprint and Walkway square footages

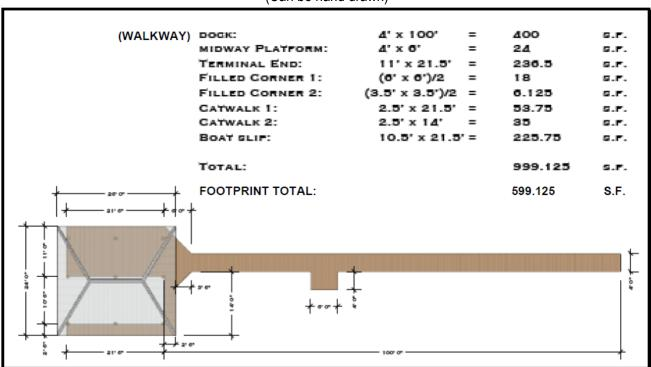
Show setbacks from side property lines extended into the water



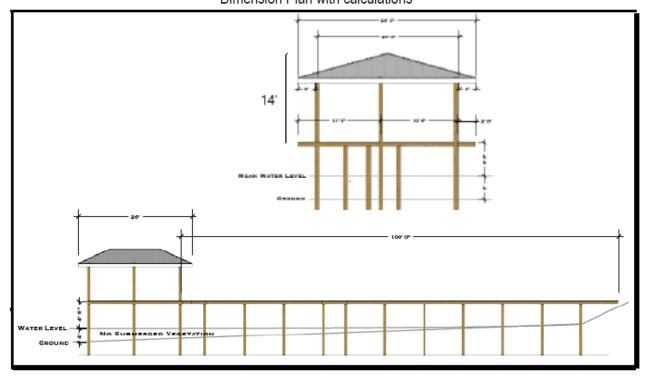
Alachua County
Department of Growth Management
10 SW 2nd Avenue, Gainesville, FL 32601
Telephone (352) 374-5249
<u>Alachua County Growth Management Website</u>

DOCK EXAMPLE DRAWINGS

(Can be hand drawn)

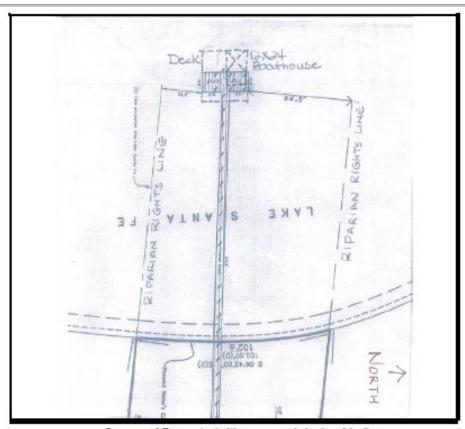


Dimension Plan with calculations

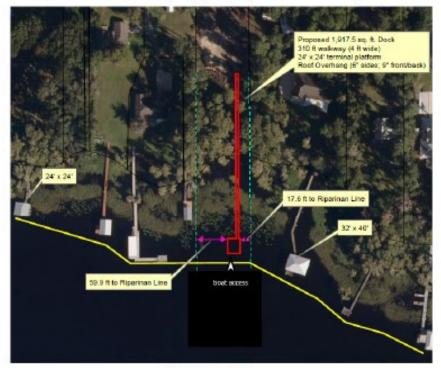


Elevation Views (Top: Lake View, Bottom: Side View)

Alachua County
Department of Growth Management
10 SW 2nd Avenue, Gainesville, FL 32601
Telephone (352) 374-5249
<u>Alachua County Growth Management Website</u>



Survey of Property (with proposed dock added)



Navigational Plan



Alachua County
Department of Public Works
5620 NW 120th Ln., Gainesville, FL 32653
Tel. 352.374.5249, Fax. 352.338.3224
Development Review & Emergency Response

Send questions to: tholmes@alachuacounty.us llalwani@alachuacounty.us

		ALACHUA COUNTY FLOOD PLAIN DEVELOPMENT PERMIT APPLICATION
		Application No.: Date Received: Date Issued:
Applicant:	Name: Address: City: Phone:	State: Zip Code:
Owner:	Name: Address: City: Phone:	State: Zip Code:
Property Des	Section: Grant: Subdivision: Plat Book:	Township: Range: Lot Block: Tax Parcel No. Page: * Date Recorded: ption: (if required, attached separate sheet)
Type of Use	Requested within cture: Resi	r*************************************
Struc		Residential tify Type: Storm Drainage Facility: Utility Construction: Fill: Other:
*****	******	**************************************
Located wit	oodplain Eleva odplain Elevati hin 75-foot Sar ertificate Requ	tion: Source: on (if available): N/A
Approved: _	Disappr	oved: Conditional Approval Per Plan: (see attached conditions)
Date		Development Review Engineer
*Plats recor	ded prior to 19	82 may not identify Flood Prone Areas.



Alachua County
Department of Public Works
5620 NW 120th Ln., Gainesville, FL 32653
Tel. 352.374.5249, Fax. 352.338.3224
Development Review & Emergency Response

Send questions to: tholmes@alachuacounty.us llalwani@alachuacounty.us

PUBLIC WORKS ADMINISTRATIVE REVIEW Section 401.20 (d) 1., 2., 3. 4. of the Unified Land Development Code

PLEASE PRINT OR TY	(PE			_
	GENERAL INFOR	MATION (BY AP	PLICANT)	
Application Date: _			DRS Date:	-
Applicant(If different from o	owner, attach letter of auth	norization – see S	ection 402.06 of ULDC)	_
	•			
			Phone	_
if applicable)			Acreage:	
			Acreage: Grant	
Legal Description	of fatcher arcci			-
	vithin the parcel, existing s ne exist on property, pleaso	_	roperty, flood plains and wetlands, on the site plan.	where
appropriate. If no	ne exist on property, pleaso	e indicate by note	on the site plan.	where
appropriate. If not	ne exist on property, pleason	e indicate by note	e, and MH replacement:	where
appropriate. If not specified hazard permit flood hazard permit	ne exist on property, please t for new Single Family Dwe t for boat docks under 600 so	e indicate by note elling, Mobile Hom quare feet:	e, and MH replacement:	where
Appropriate. If not see the see that the see t	t for new Single Family Dwe t for boat docks under 600 so s to stormwater facilities pre	e indicate by note elling, Mobile Hom quare feet: eviously approved b	e, and MH replacement: y DRC:	
Appropriate. If not see the see that the see t	t for new Single Family Dwe t for boat docks under 600 so s to stormwater facilities pre	e indicate by note elling, Mobile Hom quare feet: eviously approved b	e, and MH replacement:	
Appropriate. If not be appropriate. If not be appropriate in the following states and the following states are appropriately the following states are appropriately appropriate. If not be appropriate appr	t for new Single Family Dwe t for boat docks under 600 so s to stormwater facilities pre eater than 200 cubic yards an	e indicate by note elling, Mobile Hom quare feet: eviously approved b nd not impacting fle	e, and MH replacement: y DRC:	
Appropriate. If not be appropriate. If not be appropriate in the following states and the following states are appropriately the following states are appropriately appropriate. If not be appropriate appr	t for new Single Family Dwe t for boat docks under 600 so to stormwater facilities presented than 200 cubic yards and cubic docks.	e indicate by note elling, Mobile Hom quare feet: eviously approved b nd not impacting fle	on the site plan. e, and MH replacement: y DRC: poodplain or regulated resource areas: Date	
Flood hazard permit Flood hazard permit Minor modifications Agriculture pond gr	t for new Single Family Dwe t for boat docks under 600 so to stormwater facilities presenter than 200 cubic yards at licant	e indicate by note elling, Mobile Hom quare feet: eviously approved b nd not impacting fle	on the site plan. e, and MH replacement: y DRC: poodplain or regulated resource areas: Date	
Flood hazard permit Flood hazard permit Minor modifications Agriculture pond gr	t for new Single Family Dwe t for boat docks under 600 so to stormwater facilities presented than 200 cubic yards and cubic docks.	e indicate by note elling, Mobile Hom quare feet: eviously approved b nd not impacting fle	on the site plan. e, and MH replacement: y DRC: poodplain or regulated resource areas: Date	
Flood hazard permit Flood hazard permit Minor modifications Agriculture pond gr Signature of App Development Revie	t for new Single Family Dwe t for boat docks under 600 so to stormwater facilities presenter than 200 cubic yards at licant	e indicate by note elling, Mobile Hom quare feet: eviously approved b and not impacting fle	e, and MH replacement: y DRC: poodplain or regulated resource areas: Date Use Only)	
Flood hazard permit Flood hazard permit Minor modifications Agriculture pond gr Signature of App Development Revie	t for new Single Family Dwe t for boat docks under 600 so s to stormwater facilities pre reater than 200 cubic yards an STAFF COMME ew Staff Comments:	e indicate by note elling, Mobile Hom quare feet: eviously approved b and not impacting fle	e, and MH replacement: y DRC: poodplain or regulated resource areas: Date Use Only)	
Flood hazard permit Flood hazard permit Minor modifications Agriculture pond gr Signature of App Development Revie	t for new Single Family Dwe t for boat docks under 600 so s to stormwater facilities pre eater than 200 cubic yards an STAFF COMME ew Staff Comments: f Comments:	e indicate by note elling, Mobile Hom quare feet: eviously approved b nd not impacting fle	e, and MH replacement: y DRC: poodplain or regulated resource areas: Date Use Only)	